
Bridges and Major Retaining Structures









BUSCONNECTS DUBLIN CORE BUS CORRIDORS INFRASTRUCTURE WORKS

LUCAN TO CITY CENTRE CORE BUS CORRIDOR SCHEME

DRAWING SERIES NUMBER(S)

BCIDA-ACM-STR_IX-0006_XX_00-DR-CB-0001 BCIDA-ACM-STR KP-0006 XX 00-DR-CB-0001 BCIDA-ACM-STR GA-0006 BR 01-DR-CB-0101 BCIDA-ACM-STR GA-0006 BR 01-DR-CB-0102 BCIDA-ACM-STR_GA-0006_BR_01-DR-CB-0103 BCIDA-ACM-STR GA-0006 BR 03-DR-CB-0101 BCIDA-ACM-STR GA-0006 BR 03-DR-CB-0102 BCIDA-ACM-STR GA-0006 BR 03-DR-CB-0103 BCIDA-ACM-STR GA-0006 BR 06-DR-CB-0101 BCIDA-ACM-STR_GA-0006_RW_01-DR-CB-0101 BCIDA-ACM-STR GA-0006 RW 02-DR-CB-0101 BCIDA-ACM-STR GA-0006 RW 03-DR-CB-0101 BCIDA-ACM-STR GA-0006 RW 06-DR-CB-0101 BCIDA-ACM-STR_GA-0006_RW_06-DR-CB-0111 BCIDA-ACM-STR GA-0006 GY 01-DR-CB-0001

BCIDA-ACM-STR_GA-0006_GY_01-DR-CB-0002

BRIDGES & RETAINING STRUCTURES

DRAWING SERIES DESCRIPTION

LUCAN TO CITY CENTRE CORE BUS CORRIDOR SCHEME. BRIDGES & RETAINING STRUCTURES. COVER SHEET LUCAN TO CITY CENTRE CORE BUS CORRIDOR SCHEME. BRIDGES & RETAINING STRUCTURES. KEYPLAN LUCAN TO CITY CENTRE CORE BUS CORRIDOR SCHEME. ST03.06 BALLYDOWD PEDESTRIAN AND CYCLE BRIDGE. PLAN LUCAN TO CITY CENTRE CORE BUS CORRIDOR SCHEME. ST03.06 BALLYDOWD PEDESTRIAN AND CYCLE BRIDGE. DETAILS LUCAN TO CITY CENTRE CORE BUS CORRIDOR SCHEME. ST03.06 BALLYDOWD PEDESTRIAN AND CYCLE BRIDGE. DETAILS LUCAN TO CITY CENTRE CORE BUS CORRIDOR SCHEME. ST01.06 N4 PEDESTRIAN BRIDGE. PLAN LUCAN TO CITY CENTRE CORE BUS CORRIDOR SCHEME. ST01.06 N4 PEDESTRIAN BRIDGE. DETAILS LUCAN TO CITY CENTRE CORE BUS CORRIDOR SCHEME. ST01.06 N4 PEDESTRIAN BRIDGE. DETAILS LUCAN TO CITY CENTRE CORE BUS CORRIDOR SCHEME. ST02.06 CHAPELIZOD HILL ROAD BRIDGE. GENERAL ARRANGEMENT LUCAN TO CITY CENTRE CORE BUS CORRIDOR SCHEME. RW01.06 HERMITAGE GOLF CLUB RETAINING WALL. GENERAL ARRANGEMENT LUCAN TO CITY CENTRE CORE BUS CORRIDOR SCHEME. RW05.06 HERMITAGE MEDICAL CLINIC RETAINING WALL. GENERAL ARRANGEMENT LUCAN TO CITY CENTRE CORE BUS CORRIDOR SCHEME. RW02.06 N4 RETAINING WALL. GENERAL ARRANGEMENT LUCAN TO CITY CENTRE CORE BUS CORRIDOR SCHEME. RW03.06 CHAPELIZOD HILL RETAINING WALL NO.1. GENERAL ARRANGEMENT LUCAN TO CITY CENTRE CORE BUS CORRIDOR SCHEME. RW04.06 CHAPELIZOD HILL RETAINING WALL NO.2. GENERAL ARRANGEMENT LUCAN TO CITY CENTRE CORE BUS CORRIDOR SCHEME. GY01.06 CANTILEVER GANTRY. GENERAL ARRANGEMENT

© National Transport Authority (NTA) 2022. This drawing is confidential and the copyright in it is owned by NTA. This drawing must not be either loaned, copied or otherwise reproduced in whole or in part or used for any purpose without the prior permission of NTA. This drawing is to be used for the design element identified in

the titlebox. Other information shown is to be considered indicative only. The drawing is to be read in conjunction with all other relevant design drawings O.S. data used for plans are printed under © Ordnance Survey Ireland Government of Ireland. All rights reserved. Licence Number 2022/OSi_NMA_180 National Transport Authority. All elevations are in metres and relate to OSi Geoid Model (OSGM15) Malin Head. All Co-ordinates are in Irish

Transverse Mercator Grid (ITM) as defined by OSi active local e. GPS station. Information concerning the position of apparatus shown on this drawing is based on drawings supplied by the utility owners and/or the utility works contractor, whilst every care has been taken in the preparation of this drawing, positions should be taken as approximate and are intended for general guidance

are hereby expressly disclaimed.

only and no representation is made by the NTA as to the accuracy, completeness, sufficiency or otherwise of this drawing and the position of the apparatus. The information contained herein does not purport to be comprehensive or final as the apparatus is subject to being altered and/or superceded. expressly disclaimed Recipients should not rely on this information. Any liabilities

The information contained herein has been provided by the NTA but does not purport to be comprehensive or final. Recipients should not rely on the information. Neither the NTA nor any of its directors, officers, employees, agents, stakeholders or advisers make any representation or warrant as to, or accept any liability or responsibility in relation to, the adequacy, accuracy, reasonableness or completeness of the information provided as part of this document or any matter on which the information is based (including but not limited to loss or damage arising as a result of reliance by recipients on the information or any part of it). Any liabilities are hereby



| Description | App'd | Chk'd | Drn | Date | Rev |
|-----------------------------|-------|-------|-----|----------|-----|
| ISSUE FOR PHASE 4: PLANNING | CA | AD | AC | 29/09/22 | M01 |
| | | | | | |
| | | | | | |
| | | | | | |
| | | | | | |

LUCAN TO CITY CENTRE CORE BUS CORRIDOR SCHEME. GY02.06 PORTAL GANTRY. GENERAL ARRANGEMENT

Údarás Náisiúnta Iompair National Transport Authority

N/A

Originator Code

29/09/22

Project Code

Engineering Designer **AECOM**

Checked

A.T.DALE

MACDONALD

Approved

Drawing File Name

BUSCONNECTS DUBLIN CORE BUS CORRIDORS INFRASTRUCTURE WORKS

BCIDA-ACM-STR IX-0006 XX 00-DR-CB-0001

LUCAN TO CITY CENTRE CORE BUS CORRIDOR SCHEME BRIDGES & RETAINING STRUCTURES **COVER SHEET**

Sheet Number Status

M01

ACM DO NOT SCALE USE FIGURED DIMENSIONS ONLY

@ A1 | Drawn

@ A3 A.COSTELLO

QMS Code

BCIDA

DO NOT SCALE USE FIGURED DIMENSIONS ONLY



<u>Disclaimer</u>
a. © National Transport Authority (NTA) 2022. This drawing is confidential and the copyright in it is owned by NTA. This drawing must not be either loaned, copied or otherwise reproduced in whole or in part or used for any purpose without the prior permission of NTA. This drawing is to be used for the design element identified in the titlebox. Other information shown is to be considered indicative only. The drawing is to be read in conjunction with all

other relevant design drawings. O.S. data used for plans are printed under © Ordnance Survey Ireland Government of Ireland. All rights reserved. Licence Number 2022/OSi_NMA_180 National Transport Authority. All elevations are in metres and relate to OSi Geoid Model (OSGM15) Malin Head. All Co-ordinates are in Irish

GPS station. d. Information concerning the position of apparatus shown on this drawing is based on drawings supplied by the utility owners and/or the utility works contractor, whilst every care has been

Recipients should not rely on this information. Any liabilities

are hereby expressly disclaimed.

NTA but does not purport to be comprehensive or final. Recipients should not rely on the information. Neither the NTA nor any of its directors, officers, employees, agents, stakeholders or advisers make any representation or warranty taken in the preparation of this drawing, positions should be as to, or accept any liability or responsibility in relation to, the adequacy, accuracy, reasonableness or completeness of the information provided as part of this document or any matter on taken as approximate and are intended for general guidance only and no representation is made by the NTA as to the accuracy, completeness, sufficiency or otherwise of this which the information is based (including but not limited to loss or damage arising as a result of reliance by recipients on the drawing and the position of the apparatus. The information information or any part of it). Any liabilities are hereby contained herein does not purport to be comprehensive or final as the apparatus is subject to being altered and/or superceded. expressly disclaimed.

| N | | | | | | • | |
|---------------|-----|----------|----|----|----|-----------------------------|--------------|
| Date 29/09/22 | M01 | 29/09/22 | AC | AD | CA | ISSUE FOR PHASE 4: PLANNING | |
| Date 29/09/22 | | | | | | | R |
| Date 29/09/22 | | | | | | | Údar |
| 29/09/22 | | | | | | | |
| Project Code | | | | | | | |
| | | | | | | | Project Code |

Údarás Náisiúnta Iompair National Transport Authority Scale AS SHOWN @ A1 Drawn

ACM

BCIDA

Originator Code

AECOM

Checked

MOTT MACDONALD

Approved

C.ACTON

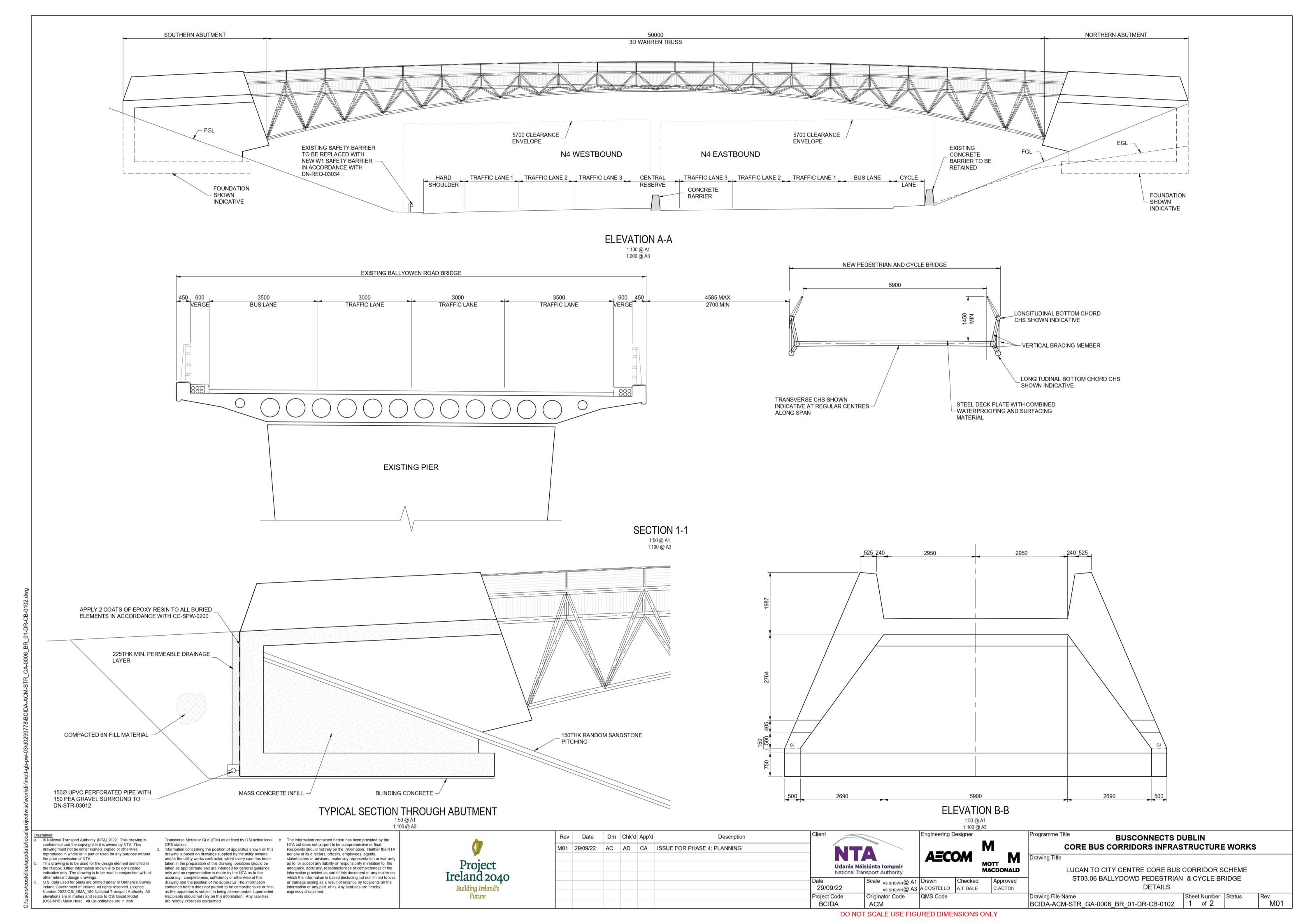
BUSCONNECTS DUBLIN CORE BUS CORRIDORS INFRASTRUCTURE WORKS

> LUCAN TO CITY CENTRE CORE BUS CORRIDOR SCHEME ST03.06 BALLYDOWD PEDESTRIAN & CYCLE BRIDGE

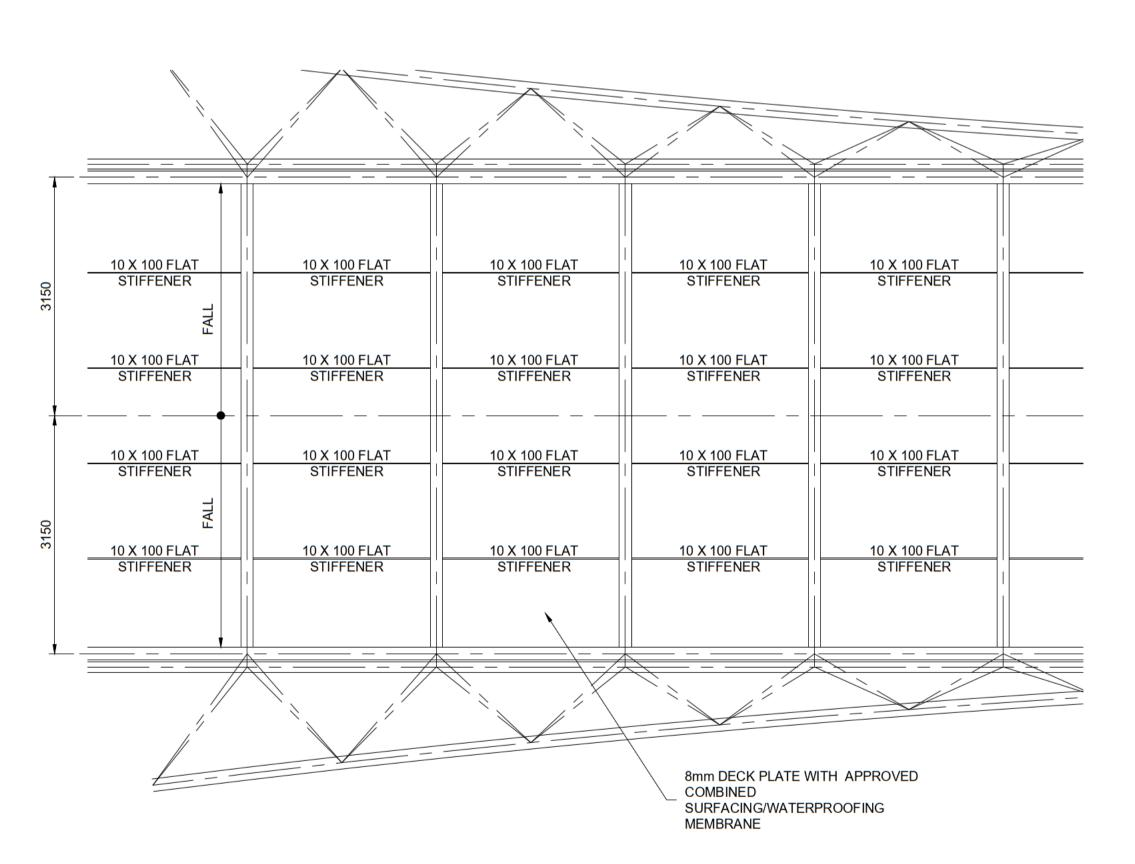
> > M01

AS SHOWN A3 A.COSTELLO A.T.DALE

QMS Code



ELEVATION ON ABUTMENT 1:50 @ A1 1:100 @ A3



TYPICAL PLAN VIEW OF DECK PLATE

1:50 @ A1 1:100 @ A3

<u>Disclaimer</u>
a. © National Transport Authority (NTA) 2022. This drawing is confidential and the copyright in it is owned by NTA. This drawing must not be either loaned, copied or otherwise reproduced in whole or in part or used for any purpose without the prior permission of NTA. This drawing is to be used for the design element identified in the titlebox. Other information shown is to be considered indicative only. The drawing is to be read in conjunction with all other relevant design drawings. O.S. data used for plans are printed under © Ordnance Survey contained herein does not purport to be comprehensive or final

Ireland Government of Ireland. All rights reserved. Licence Number 2022/OSi_NMA_180 National Transport Authority. All elevations are in metres and relate to OSi Geoid Model

(OSGM15) Malin Head. All Co-ordinates are in Irish

Transverse Mercator Grid (ITM) as defined by OSi active local e. The information contained herein has been provided by the GPS station. d. Information concerning the position of apparatus shown on this drawing is based on drawings supplied by the utility owners and/or the utility works contractor, whilst every care has been taken in the preparation of this drawing, positions should be taken as approximate and are intended for general guidance only and no representation is made by the NTA as to the accuracy, completeness, sufficiency or otherwise of this drawing and the position of the apparatus. The information

as the apparatus is subject to being altered and/or superceded.

Recipients should not rely on this information. Any liabilities

are hereby expressly disclaimed.

NTA but does not purport to be comprehensive or final. Recipients should not rely on the information. Neither the NTA nor any of its directors, officers, employees, agents, stakeholders or advisers make any representation or warranty as to, or accept any liability or responsibility in relation to, the adequacy, accuracy, reasonableness or completeness of the information provided as part of this document or any matter on which the information is based (including but not limited to loss or damage arising as a result of reliance by recipients on the information or any part of it). Any liabilities are hereby expressly disclaimed.



| Rev | Date | Dm | Chk'd | App'd | Description | Client |
|-----|----------|----|-------|-------|-----------------------------|------------------------|
| M01 | 29/09/22 | AC | AD | CA | ISSUE FOR PHASE 4: PLANNING | N |
| | | | | | | Údará Natior |
| | | | | | | Date 29/09/22 |
| | | | | | | Project Code BCIDA |

Engineering Designer **AECOM** Údarás Náisiúnta Iompair National Transport Authority

MOTT MACDONALD Scale AS SHOWN A3 A.COSTELLO Checked A.T.DALE Approved C.ACTON

BUSCONNECTS DUBLIN CORE BUS CORRIDORS INFRASTRUCTURE WORKS

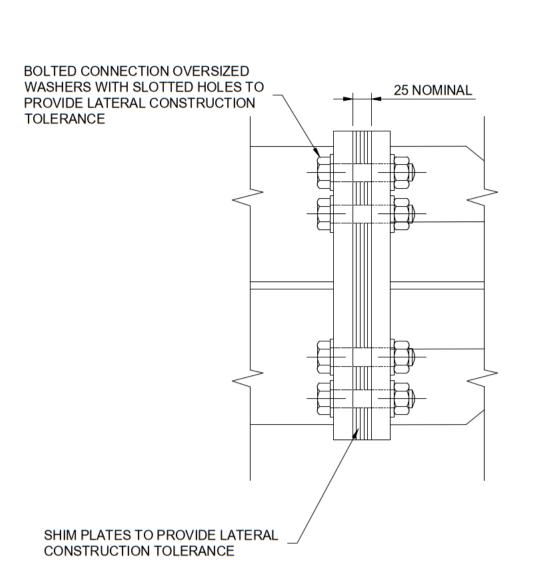
LUCAN TO CITY CENTRE CORE BUS CORRIDOR SCHEME ST03.06 BALLYDOWD PEDESTRIAN & CYCLE BRIDGE **DETAILS** Sheet Number Status Drawing File Name

BCIDA-ACM-STR_GA-0006_BR_01-DR-CB-0103 2 of 2

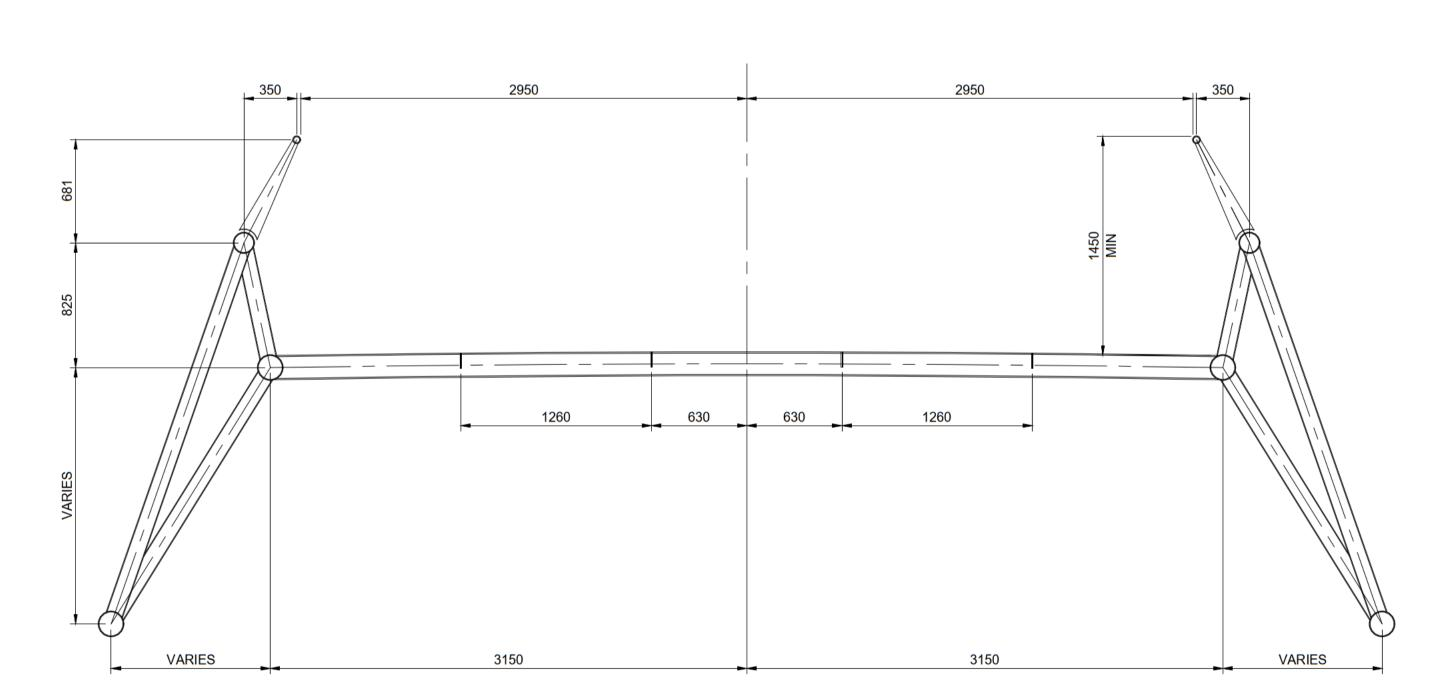
M01

ACM DO NOT SCALE USE FIGURED DIMENSIONS ONLY

QMS Code

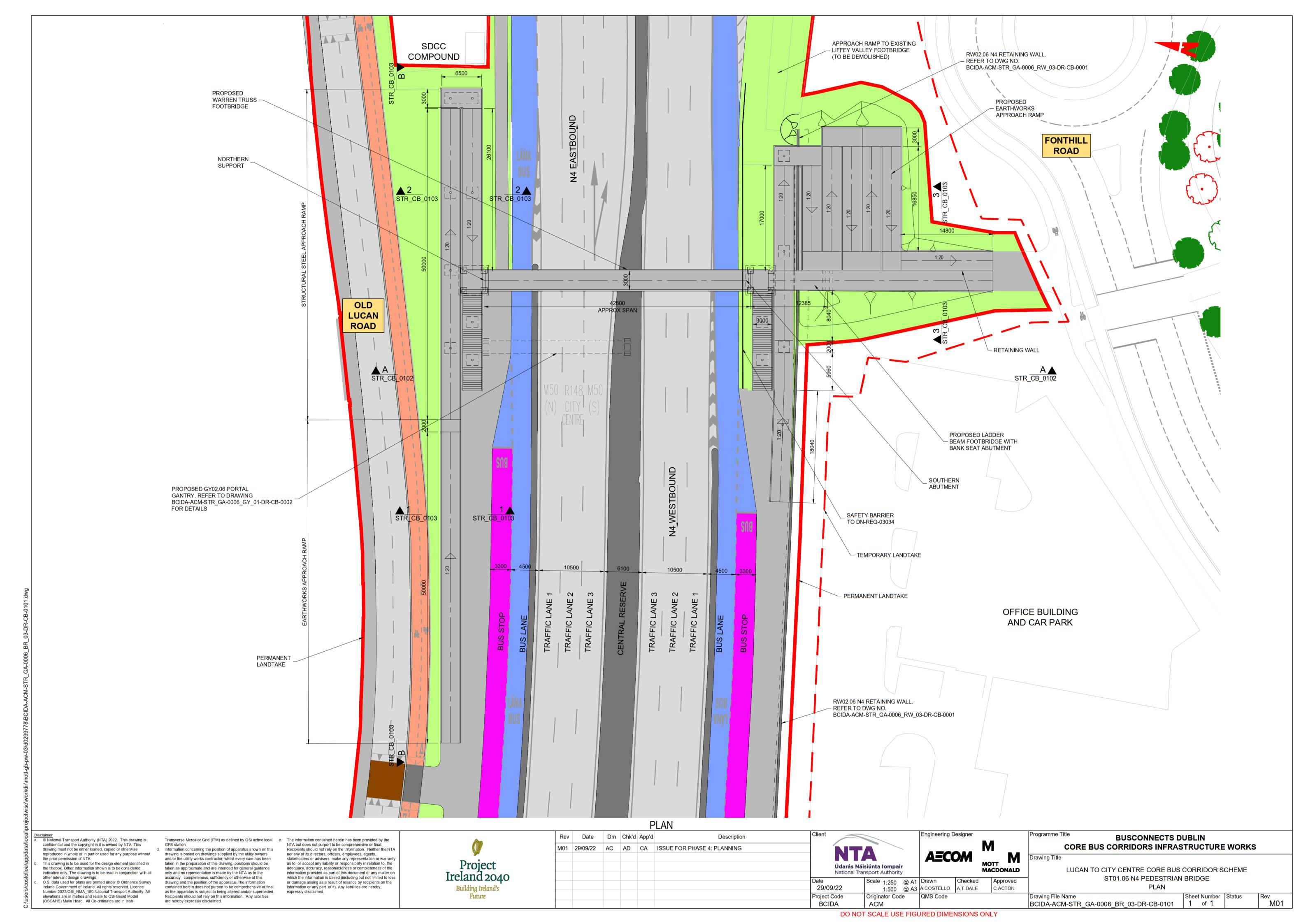


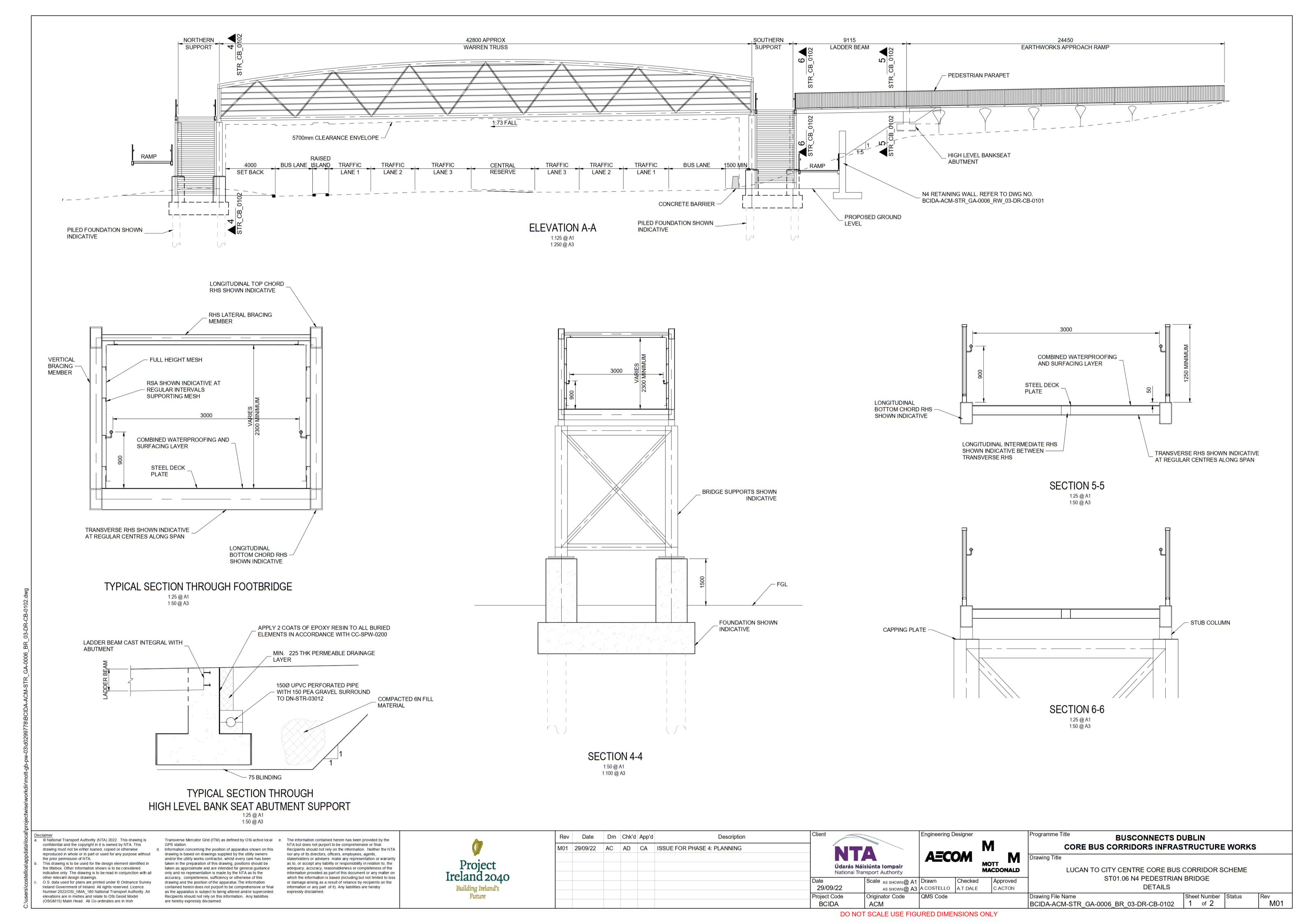
DETAIL A 1:5 @ A1 1:10 @ A3

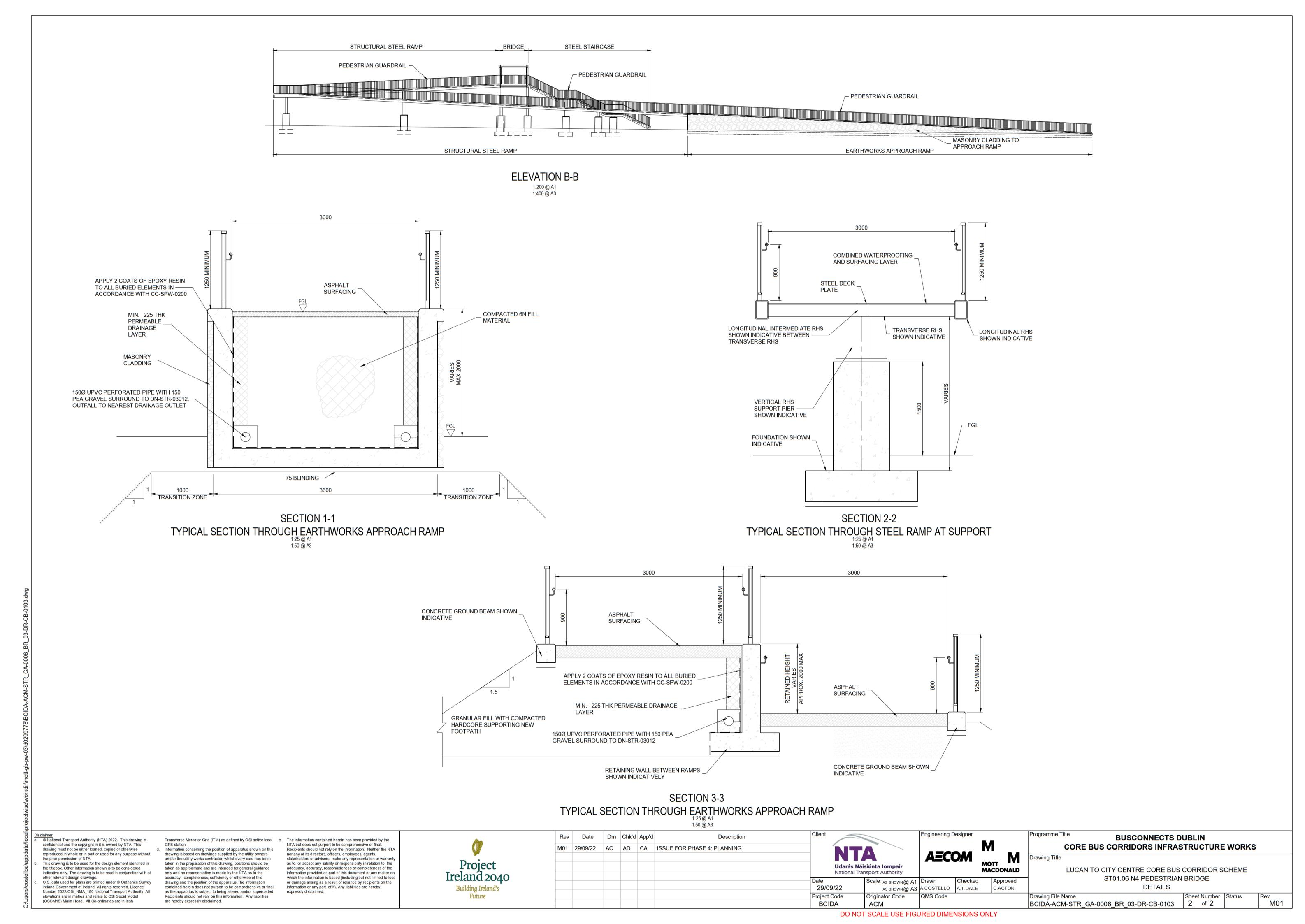


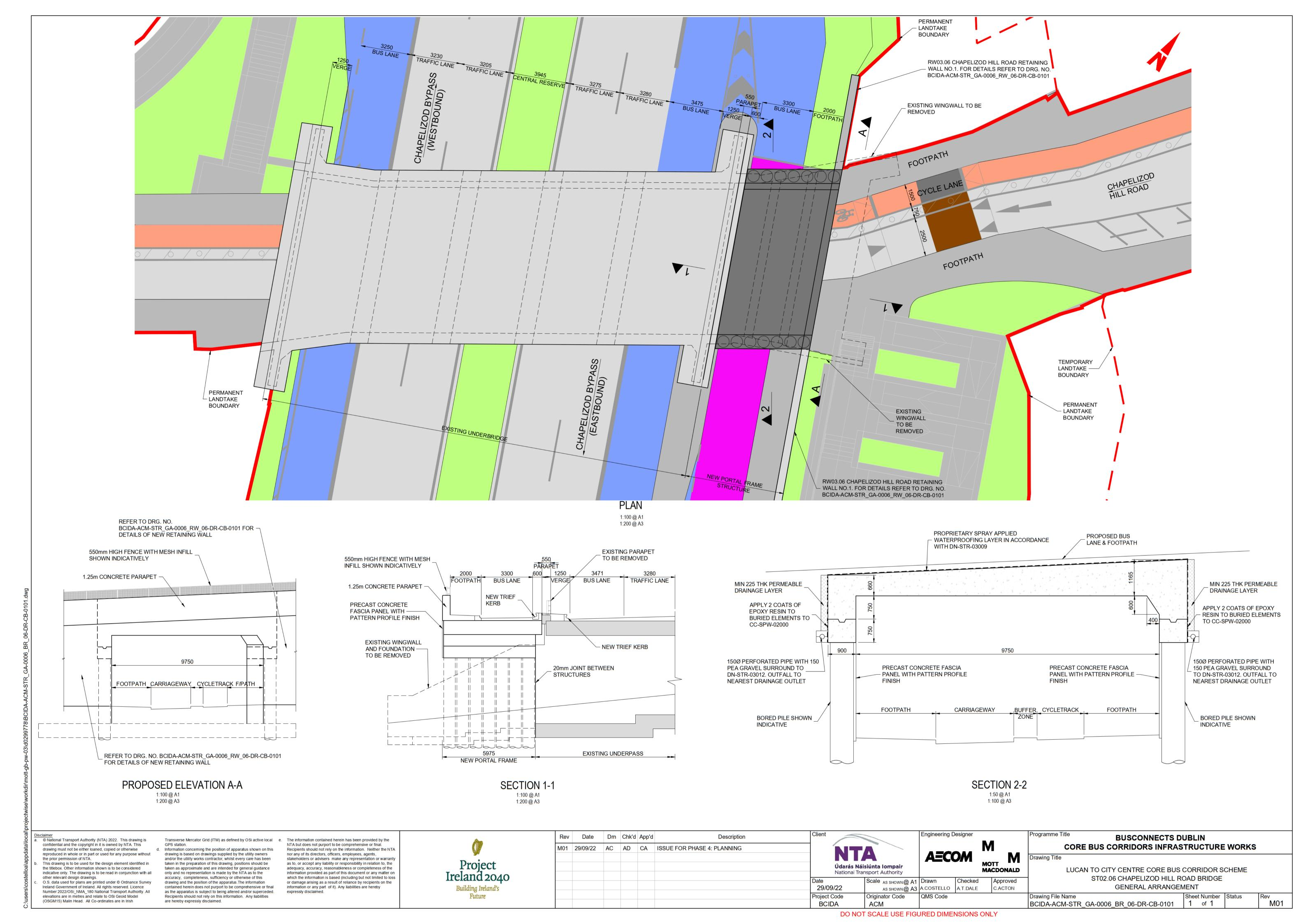
1:25 @ A1 1:50 @ A3

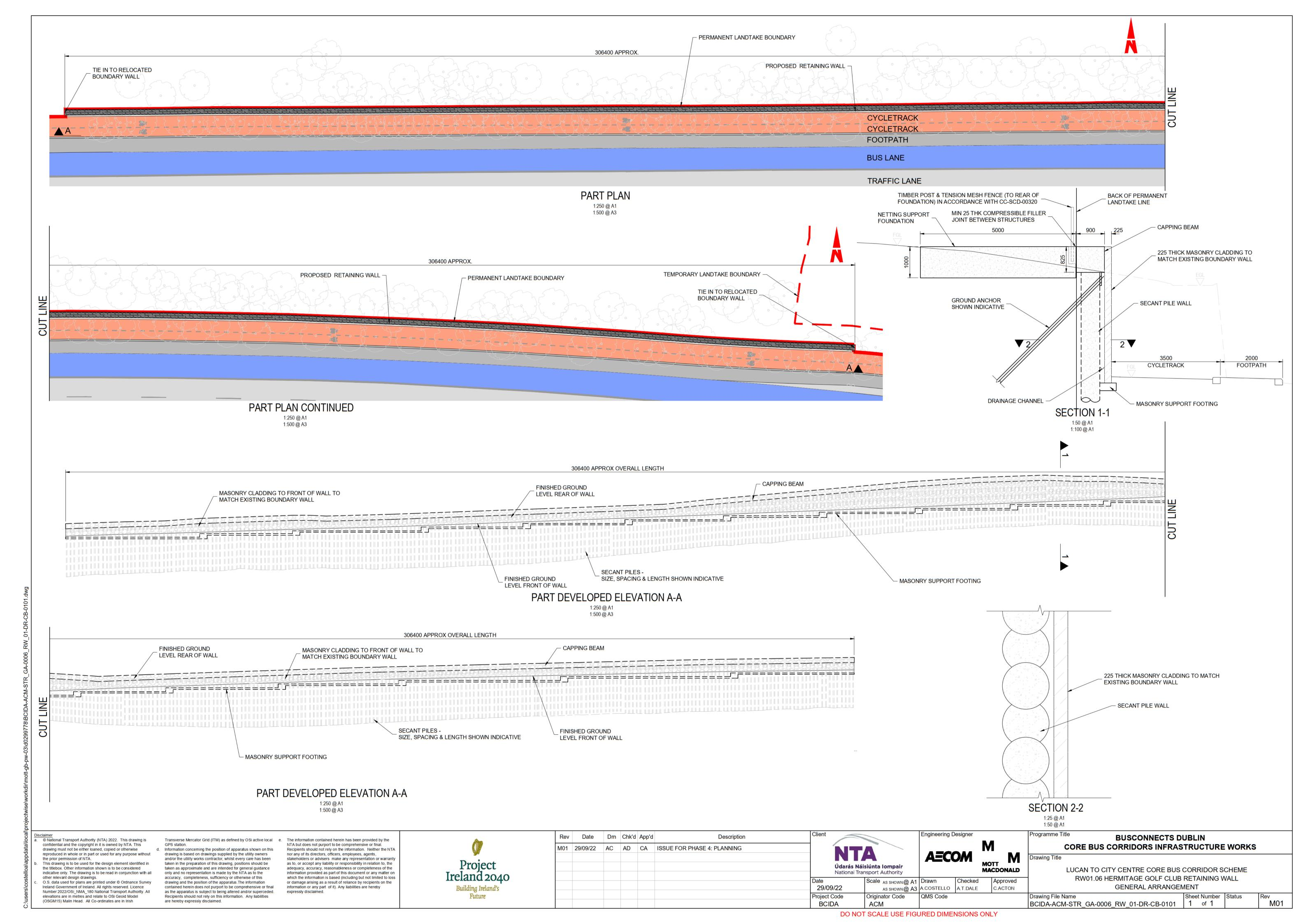
Originator Code

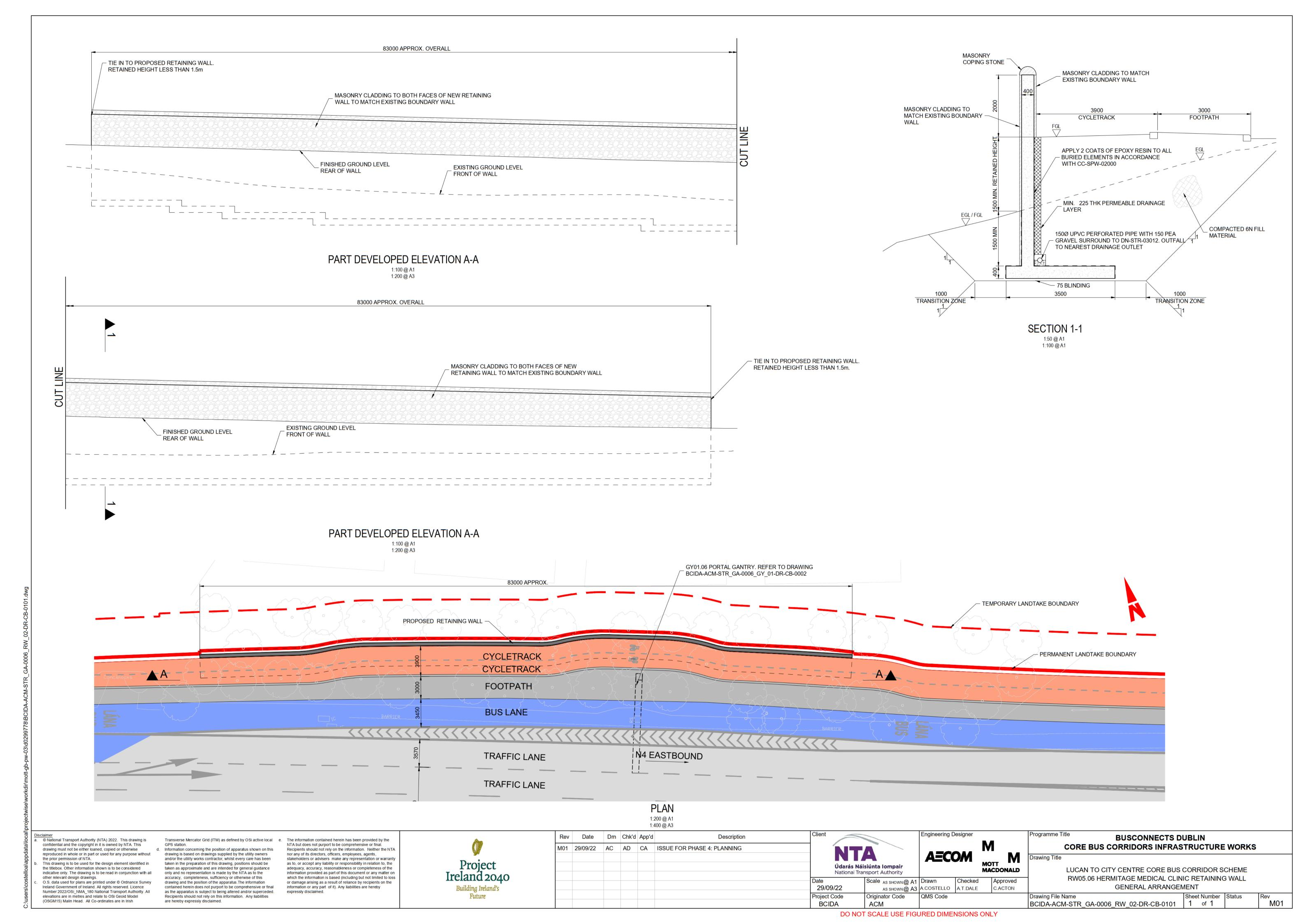


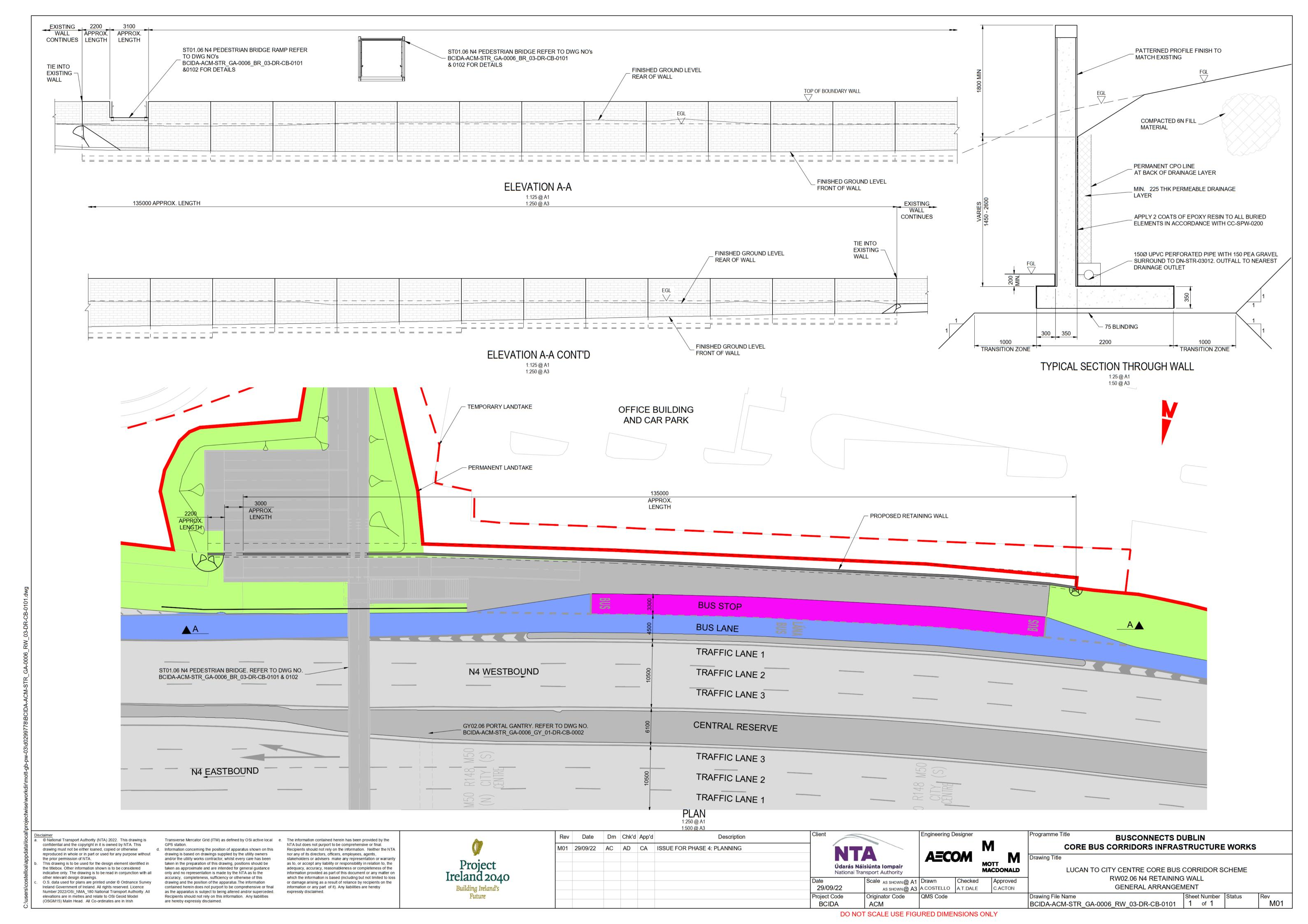


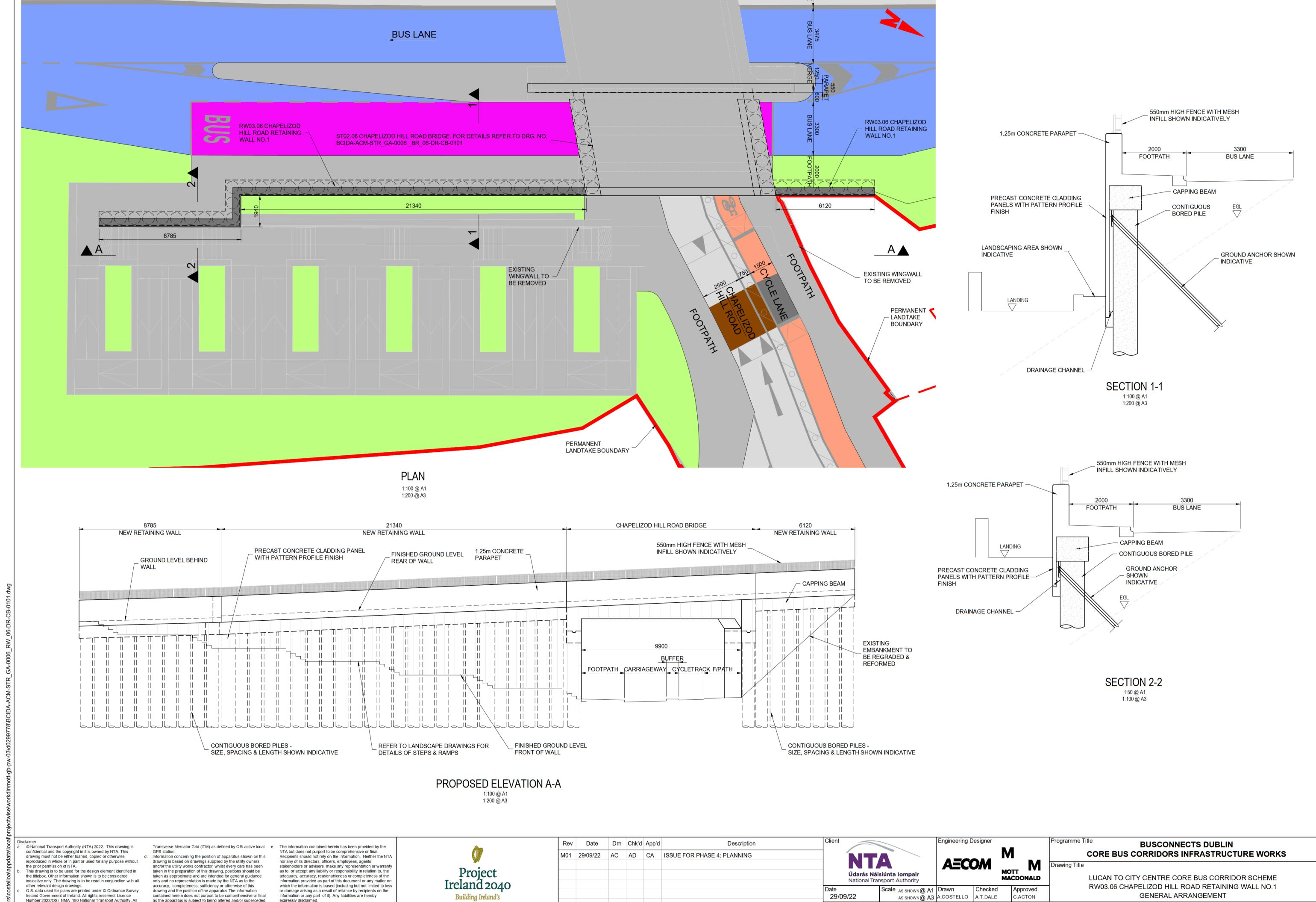












as the apparatus is subject to being altered and/or superceded.

Recipients should not rely on this information. Any liabilities

are hereby expressly disclaimed.

expressly disclaimed.

Number 2022/OSi_NMA_180 National Transport Authority. All

elevations are in metres and relate to OSi Geoid Model

(OSGM15) Malin Head. All Co-ordinates are in Irish

Originator Code

ACM

Project Code

BCIDA

QMS Code

C.ACTON

GENERAL ARRANGEMENT Drawing File Name Sheet Number Status BCIDA-ACM-STR GA-0006 RW 06-DR-CB-0101

M01

